
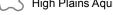
## 12-Year Average Rate of Groundwater Level Change in the High Plains Aquifer Based on KGS groundwater elevation change from 2002-2004 average conditions to 2014-2016 average conditions.

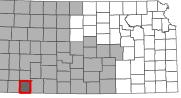
						Meade		
T30S R37W	130S R36₩	T305 R35W	T30S R34W eward	T30S R33W	T305 R32W	T30S R31W	T30S R30W	T30S R29W
- <del>T315</del>	T31S	<b>T3</b> 1S	T31S	T31S	T31S	T315	T31S	T31S
- R37W	R36W	R35W	R34W	R33W	R32W	R31W	R30W	R29W
T32S	T32S	T32S	T32S	T32S	T32S	T32S	T32S	T32S
R37W	R36W	R35W	R34W	R33W	R32W	R31W	R30W	R29W
T33S	T33S	T33S	T33S	T33S	T33S	T33S	T33S	T33S
R37W	R36W	R3\$W	R34W	R33W	R32W	R31W	R30W	R29W
T348	T34S	T34S	T34S	T34S	T34S	T34S	T34S	T34S
R3710	R36W	R35W	R34W	R33W	R32W	R31W	R30W	R29W
T35S	T35S	T35S	T35S	T355	T35S	T35S	T35S	/ T35S
R37W	R36W	R35W	R34W	R33W	R32W	R31W	R30W	R29W

## Rate of groundwater decline (Feet per year)



**High Plains Aquifer** 





Ν

A

